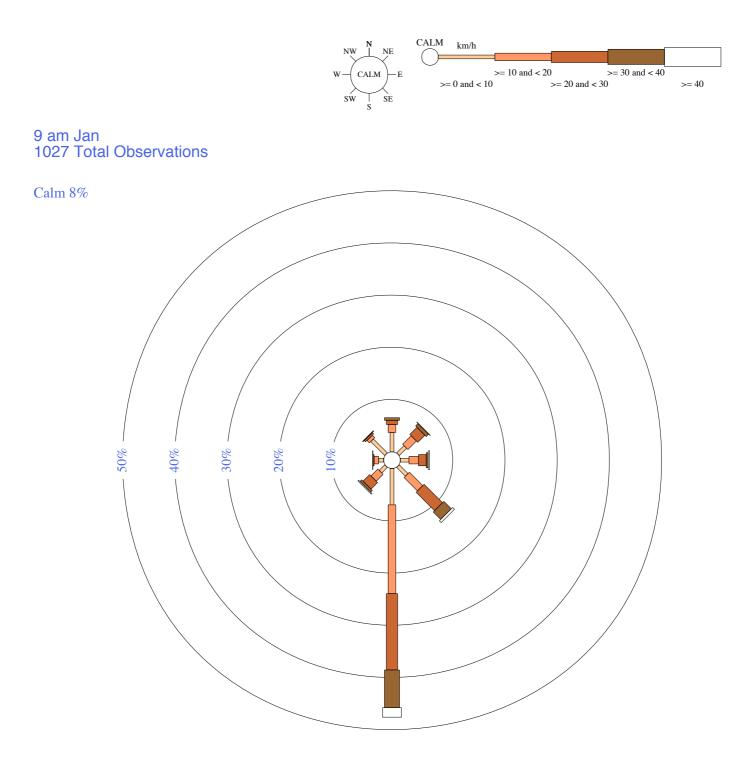
Custom times selected, refer to attached note for details

## PORT AUGUSTA POWER STATION

Site No: 019066 • Opened Feb 1958 • Still Open • Latitude: -32.528° • Longitude: 137.79° • Elevation 7m

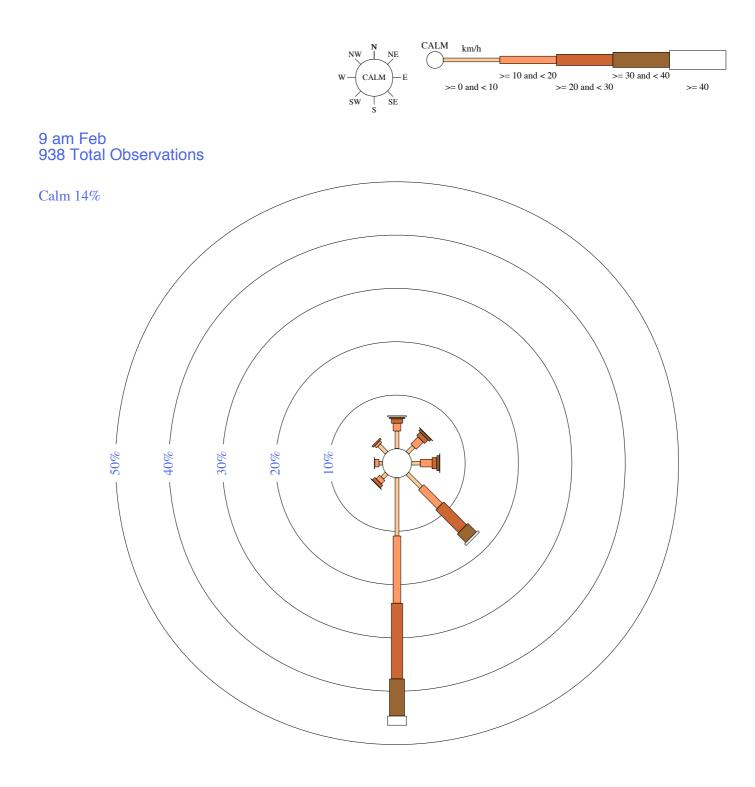




Custom times selected, refer to attached note for details

## PORT AUGUSTA POWER STATION

Site No: 019066 • Opened Feb 1958 • Still Open • Latitude: -32.528° • Longitude: 137.79° • Elevation 7m

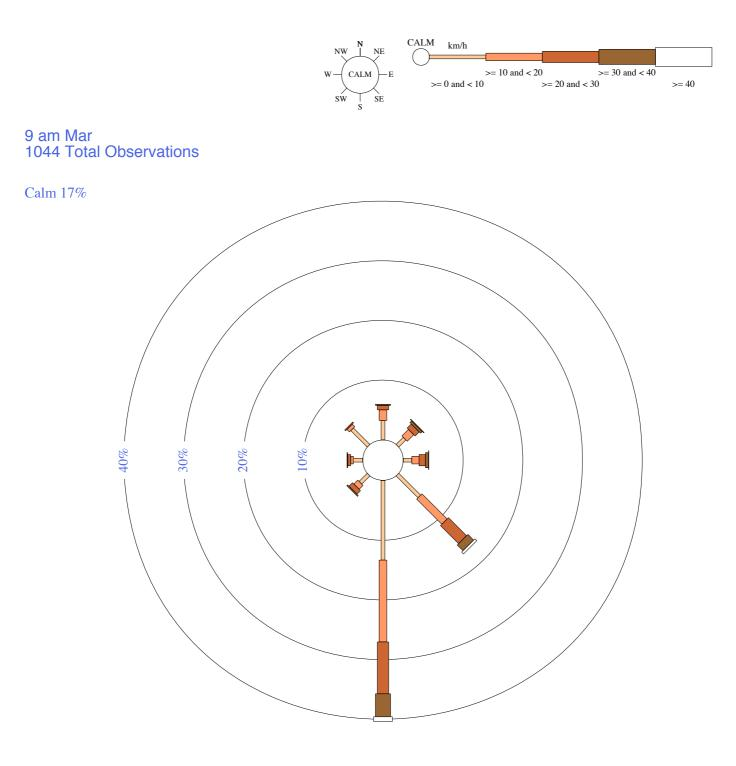




Custom times selected, refer to attached note for details

## PORT AUGUSTA POWER STATION

Site No: 019066 • Opened Feb 1958 • Still Open • Latitude: -32.528° • Longitude: 137.79° • Elevation 7m



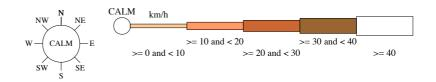


Custom times selected, refer to attached note for details

## PORT AUGUSTA POWER STATION

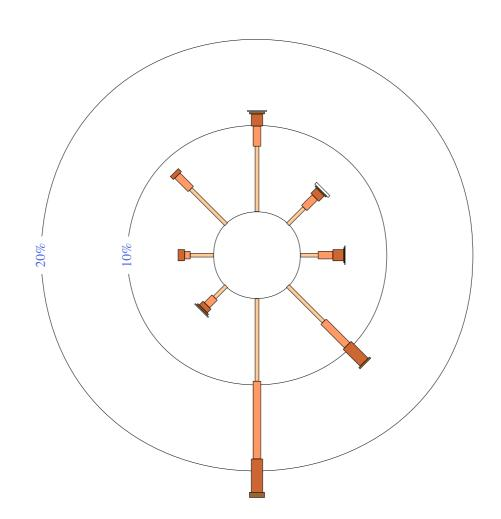
Site No: 019066 • Opened Feb 1958 • Still Open • Latitude: -32.528° • Longitude: 137.79° • Elevation 7m

An asterisk (\*) indicates that calm is less than 0.5%. Other important info about this analysis is available in the accompanying notes.



9 am Apr 1009 Total Observations

## Calm 25%



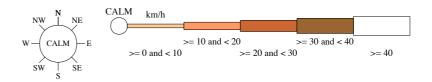


Custom times selected, refer to attached note for details

# PORT AUGUSTA POWER STATION

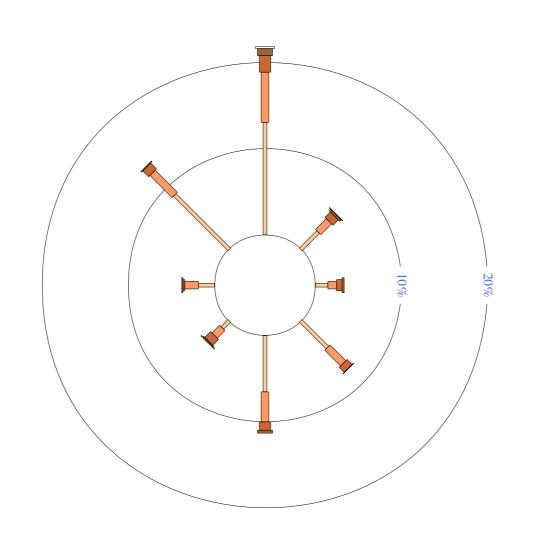
Site No: 019066 • Opened Feb 1958 • Still Open • Latitude: -32.528° • Longitude: 137.79° • Elevation 7m

An asterisk (\*) indicates that calm is less than 0.5%. Other important info about this analysis is available in the accompanying notes.



9 am May 1050 Total Observations

Calm 29%

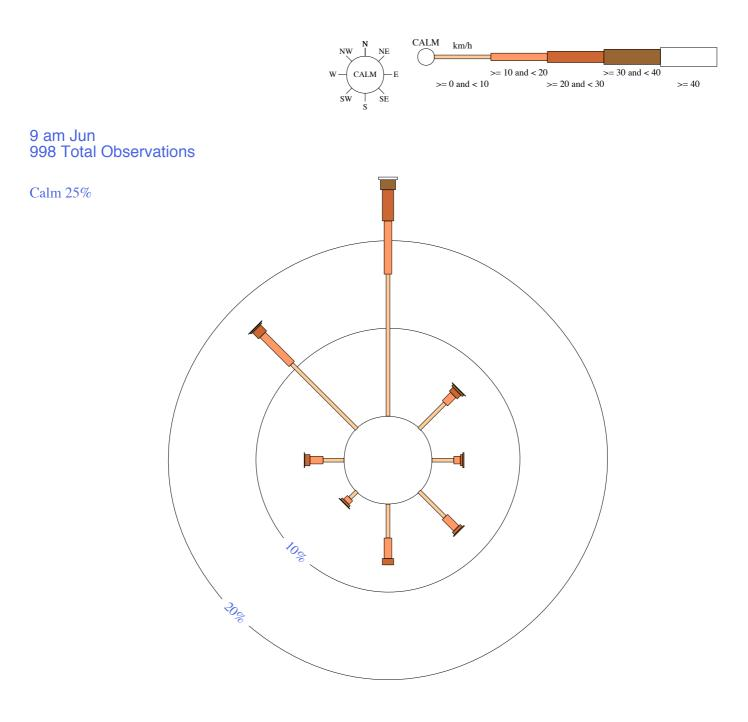




Custom times selected, refer to attached note for details

# PORT AUGUSTA POWER STATION

Site No: 019066 • Opened Feb 1958 • Still Open • Latitude: -32.528° • Longitude: 137.79° • Elevation 7m





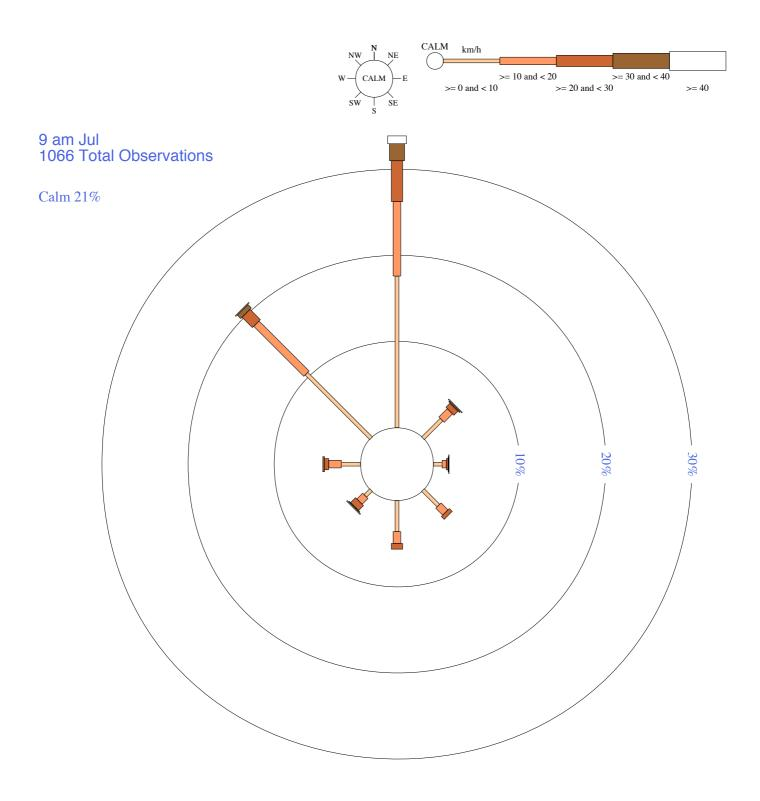
Custom times selected, refer to attached note for details

### PORT AUGUSTA POWER STATION

Site No: 019066 • Opened Feb 1958 • Still Open • Latitude: -32.528° • Longitude: 137.79° • Elevation 7m

An asterisk (\*) indicates that calm is less than 0.5%.

Other important info about this analysis is available in the accompanying notes.

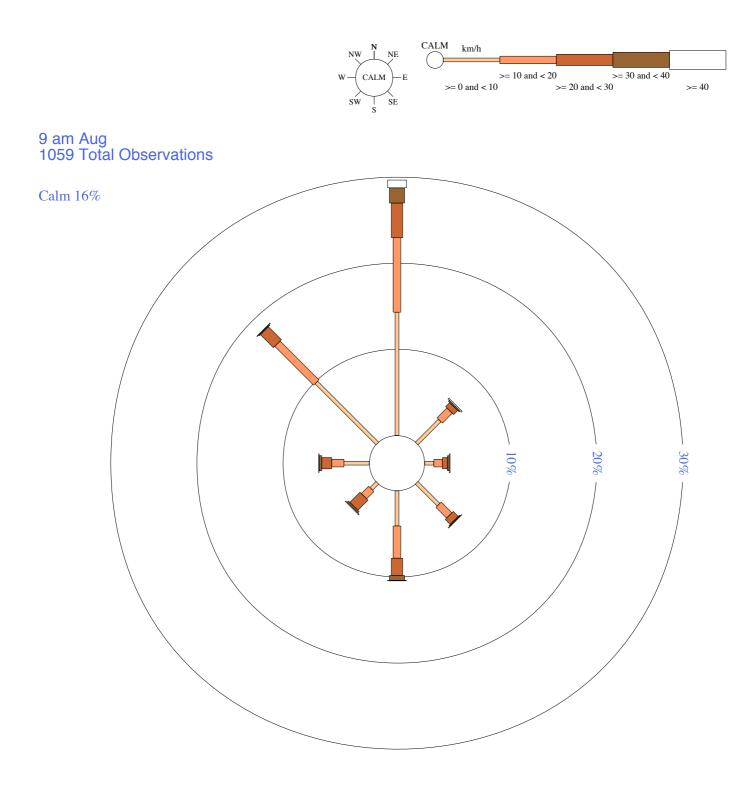




Custom times selected, refer to attached note for details

## PORT AUGUSTA POWER STATION

Site No: 019066 • Opened Feb 1958 • Still Open • Latitude: -32.528° • Longitude: 137.79° • Elevation 7m

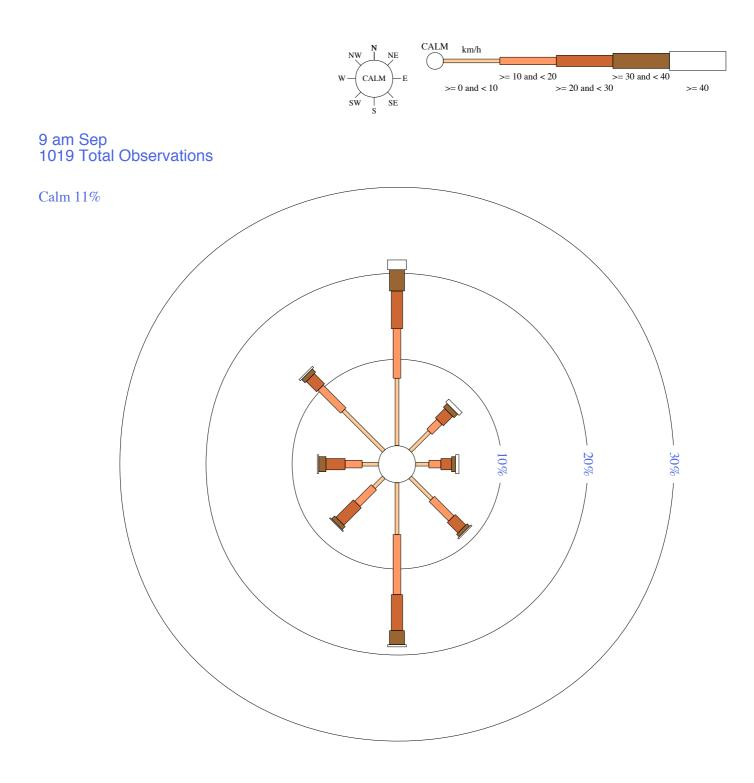




Custom times selected, refer to attached note for details

## PORT AUGUSTA POWER STATION

Site No: 019066 • Opened Feb 1958 • Still Open • Latitude: -32.528° • Longitude: 137.79° • Elevation 7m

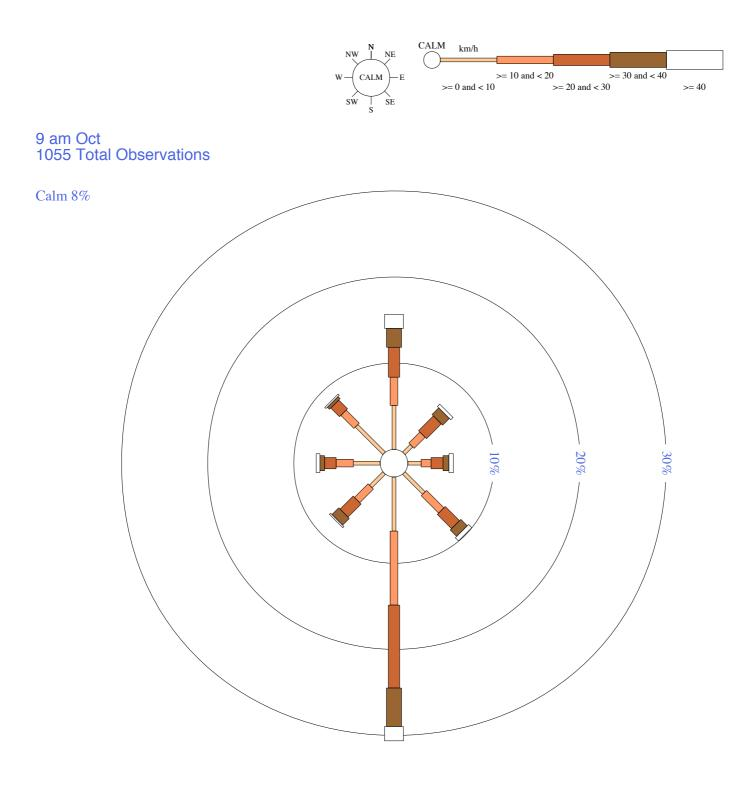




Custom times selected, refer to attached note for details

## PORT AUGUSTA POWER STATION

Site No: 019066 • Opened Feb 1958 • Still Open • Latitude: -32.528° • Longitude: 137.79° • Elevation 7m

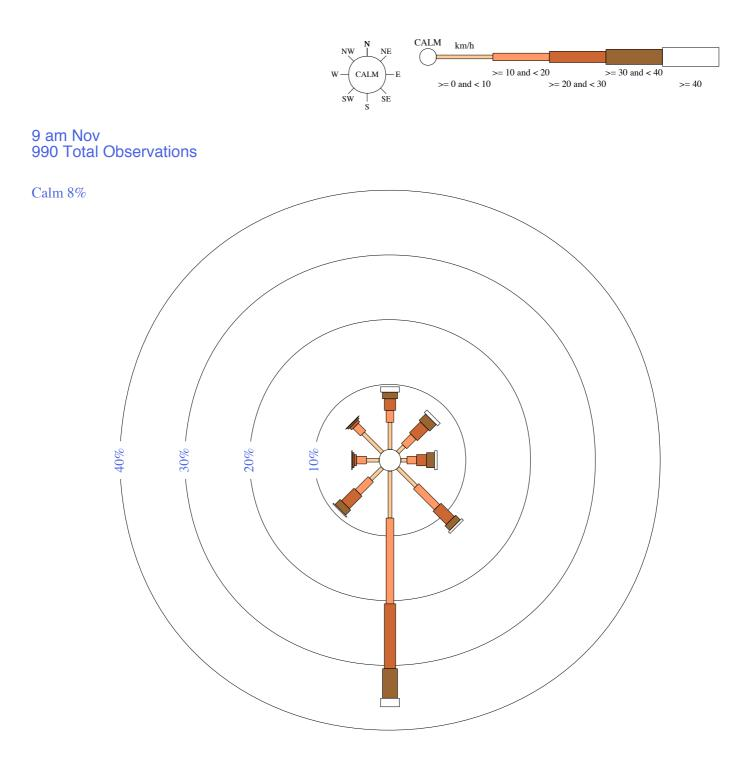




Custom times selected, refer to attached note for details

## PORT AUGUSTA POWER STATION

Site No: 019066 • Opened Feb 1958 • Still Open • Latitude: -32.528° • Longitude: 137.79° • Elevation 7m

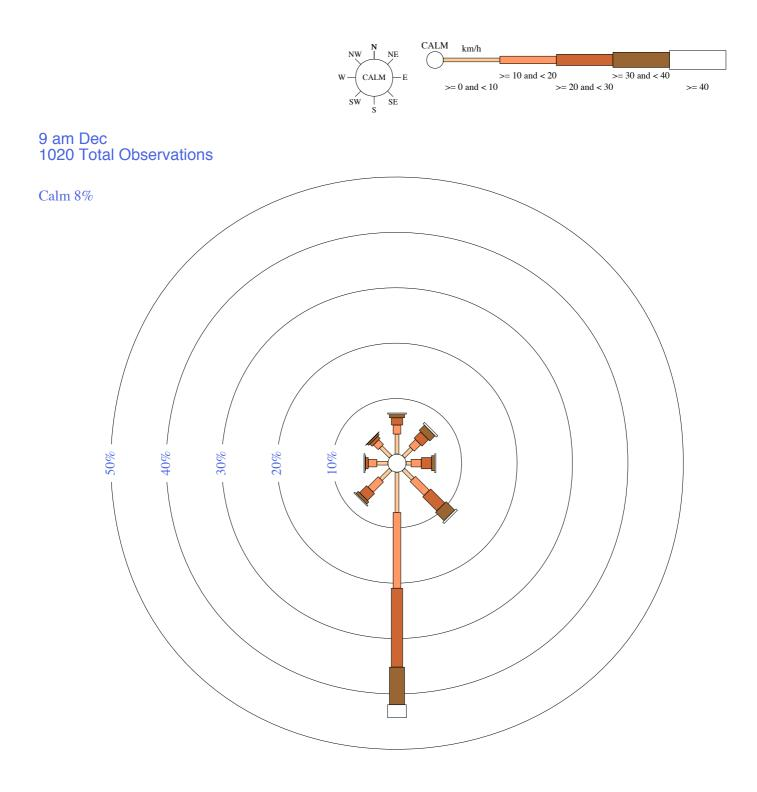




Custom times selected, refer to attached note for details

## PORT AUGUSTA POWER STATION

Site No: 019066 • Opened Feb 1958 • Still Open • Latitude: -32.528° • Longitude: 137.79° • Elevation 7m





Custom times selected, refer to attached note for details

## PORT AUGUSTA POWER STATION

Site No: 019066 • Opened Feb 1958 • Still Open • Latitude: -32.528° • Longitude: 137.79° • Elevation 7m

